A. River Valley Civilizations, p. 30

1. Identify the modern country in which you would find the following rivers

Nile: _____

Tigris/Euphrates: _____

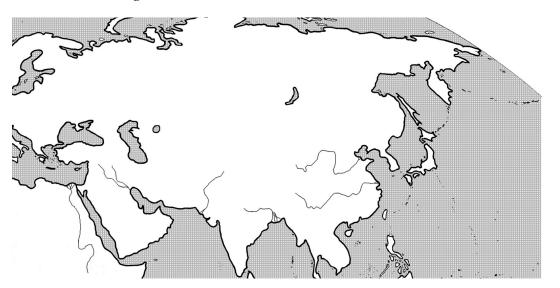
Indus: _____

Huang He: _____


2. Identify three river valleys that were connected through trade and one that was not. Sketch and label the river-valley civilizations and their trading contacts.

Connected through trade:_____

Not connected through trade: _____

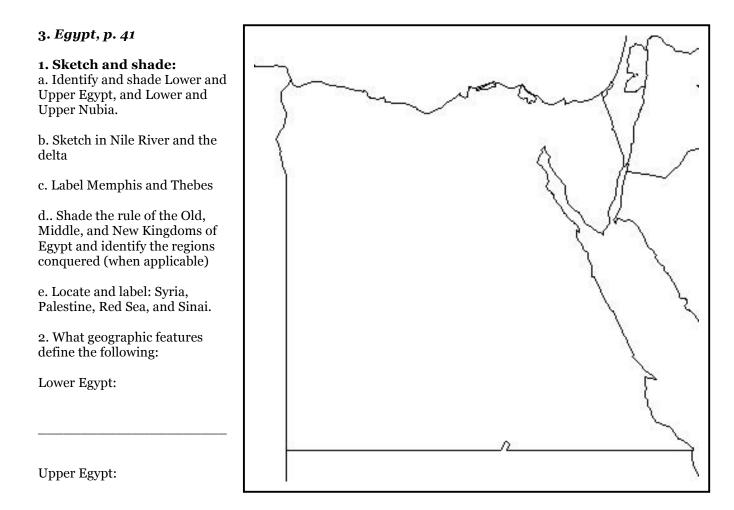


3. Identify in what order these river valleys emerged.



^{2.} According to the map, what has happened to the river courses over time?

3. Southern Mesopotamia is an alluvial plain. "Plain" indicates that it is flat. What does "alluvial" indicate?



^{3.} Locate and identify the resources available in the desert regions surrounding the Nile. Sketch them on the map.